### ST. TAMMANY PARISH COUNCIL

#### ORDINANCE

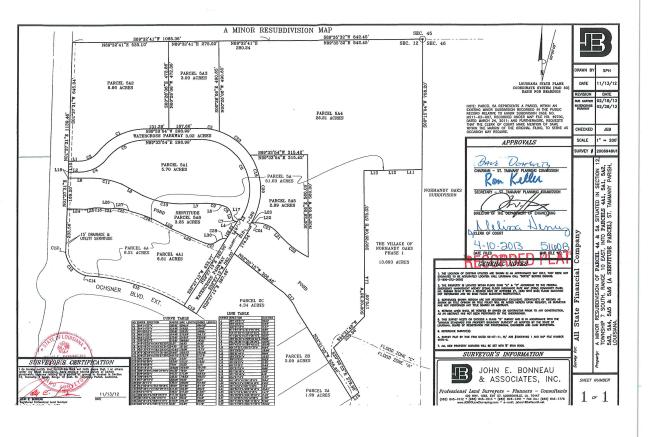
ORDINANCE CALENDAR NO: <u>6715</u>	ORDINANCE COUNCIL SERIES NO:
COUNCIL SPONSOR: <u>LORINO/COOPER</u>	PROVIDED BY: PUBLIC WORK
INTRODUCED BY:	SECONDED BY:
ON THE $\underline{8}$ DAY OF $\underline{JULY}$ , $\underline{2021}$	
AN ORDINANCE ACCEPTING FITHE ROAD AND DRAINAGE WATERCROSS PARKWAY (WAR	INVENTORIES, SPECIFICALLY
WHEREAS, Developer/Owner(s) have dedicate finalized subdivision plat recorded in the Clerk of Co	ed the rights of way to the public as indicated on the ourt's office.
THE PARISH OF ST. TAMMANY HEREBY Obase, surface drainage ditches, culverts, laterals, contherwise appertaining to the below indicated development and shall be incorporated in the Parish Maintenance.	opments and authorized in the Resolution/Ordinance
BE IT FURTHER ORDAINED: that all paris methods pertaining to the Parish Selective Maintena	sh regulations, policies, procedures and operating nce System.
Streets to be accepted into the maintenance syste	em are named:
DEVELOPMENT/SUBDIVISION STREET/PO	OND NAME:
Watercross Parkway for 2,039 ft. (R01E042)	
Watercross Parkway Bridge - 45 ft. timber bridg	e (B01E042)
REPEAL: All ordinances or parts of Ordinances	in conflict herewith are hereby repealed.
SEVERABILITY: If any provision of this Ordin not affect other provisions herein which can be given the provisions of this Ordinance are hereby declared	•
EFFECTIVE DATE: This Ordinance shall becor	me effective fifteen (15) days after adoption.
MOVED FOR ADOPTION BY:	SECONDED BY:
WHEREUPON THIS ORDINANCE WAS SUE FOLLOWING:	BMITTED TO A VOTE AND RESULTED IN THE
YEAS:	
NAYS:	
ABSTAIN:	
ABSENT:	

THIS ORDINANCE WAS DECLARED DULY ADOPTED AT A REGULAR MEETING OF THE PARISH COUNCIL ON THE 5 DAY OF <u>AUGUST</u> , <u>2021</u> ; AND BECOMES ORDINANCE COUNCIL SERIES NO
MICHAEL R. LORINO, JR. , COUNCIL CHAIRMAN
ATTEST:
WATER BLACK EN COLDICH CLERK
KATRINA L. BUCKLEY, COUNCIL CLERK
MICHAEL B. COOPER, PARISH PRESIDENT
Published Introduction: JUNE 30 , 2021
Published Adoption:, <u>2021</u>
Delivered to Parish President:, 2021 at
Returned to Council Clerk:, 2021 at

## ADMINISTRATIVE COMMENT

Reference N	0
Administrativ	e Department: <u>Public Works</u>
PURPOSE:	To accept finalized subdivision into the road inventory.  Developer/Owners(s) have dedicated the rights of way to the public as indicated on the finalized subdivision plats recorded in the Clerk of Court's Office.

RECOMMENDATION: The Public Works Department recommends adoption.



# ST. TAMMANY PARISH COUNCIL

## RESOLUTION

RESOLUTION COUNCIL SERIES NO: C-6318

COUNCIL SPONSOR: LORINO/COOPER PROVIDED BY: ENGINEERING
RESOLUTION TO TAKE ACTION ON WARRANTY AND
PERFORMANCE OBLIGATIONS

WHEREAS, The Department of Finance and the Department of Engineering have notified the Parish Council that certain securities for subdivision Performance and Warranty Obligations are maturing in the near future; and

WHEREAS, these Performance and Warranty Obligations have been reviewed by said Departments which have made recommendations thereon to the Parish Council.

THE PARISH OF ST. TAMMANY HEREBY RESOLVES, by the St. Tammany Parish Council steapstoly as the governing authority, that it bereby accepts the recommendation of the Department of Finance and the Department of Engineering, and approves the following action regarding Performance and Warrany Obligations as shown.

BE IT FURTHER RESOLVED, that failure to renew or to post an acceptable security on its due date will cause same to be called, and the Department of Finance and the Department of Engineering are hereby authorized and directed to do so.

2nd Filing	WARRANTY (Extended) WARRANTY WARRANTY	Release Release upon expiration
	ended) RRANTY RRANTY	Release upon expiration
, Parcel C.I	RRANTY RRANTY	Release upon expiration
ision, Parcel C-1	RRANTY RRANTY	Release upon expiration
ision, Parcel C-1 2020	RRANTY RRANTY	Release upon expiration
Amount: \$18,800.00 Expires: October 18, 2020 Ward 1, District 1	RRANTY	
Expires: October 18, 2020 Ward 1, District 1	RRANTY	
Ward 1, District 1	RRANTY	
	RRANTY	
Grand Oaks Subdivision, Phase 2-C WAI	17.7	Extend for one (1) year or
	(Extended)	until the work is satisfactorily
Expires: October 18, 2020		accomplished.
Ward 1, District 1		
Guste Island Estates Subdivision, Parcel D-2 WAI	WARRANTY	Extend for one (1) year or
Amount: \$ 64,300.00 (Ext	(Extended)	until the work is satisfactorily
Expires: October 9, 2020		accomplished.
Ward 1, District 4		
Sherry Court (Angelic Estates Subdivision) WA	WARRANTY	Extend for one (1) year or
		until the work is satisfactorily
Expires: October 16, 2020		accomplished.
Ward 3, District 2		
$\dashv$		
The Preserve at River Chase Subdivision, Phase 1-B   WA	WARRANTY	Extend for one (1) year or
Amount: \$ 14,300.00		until the work is satisfactorily
Expires: October 19, 2020		accomplished.
Ward 1, District 1		

Watercross Parkway (Timber Vehicular Bridge)	WARRANTY Release	Release
Minor Subdivision #MS13-01-003		
Amount: \$ 25,000.00		
Expires: January 8, 2021		
Ward 1, District 1		
Watercross Parkway (Roadway)	WARRANTY	Release
Minor Subdivision #MS13-01-003		
Amount: \$ 48,600.00		
Expires: January 8, 2021		
Ward 1. District 1		

THIS RESOLUTION HAVING BEEN SUBMITTED TO A VOTE, THE VOTE THEREON WAS AS FOLLOWS:

MOVED FOR ADOPTION BY: MR. STEFANCIK SECONDED BY: MS. TANNER

YEAS, DEAN, CAZAUBON, LORINO, TOLEDANO, TANNER, DAVIS, CANULETTE, M. SMITH, O'BRIEN, STEFANCIK, BINDER, AIREY, T. SMITH (13)

NAYS: (0)

ABSTAIN: (0)

ABSENT: FITZGERALD (1)

THIS RESOLUTION WAS DECLARED ADOPTED ON THE  $3\,$  DAY OF SEPTEMBER , 2020, AT A REGULAR MEETING OF THE PARISH COUNCIL, A QUORUM OF THE MENBERS BEING PRESENT AND YOTING.

MICHAEL R. LOKINO, 187-OUNCIL CHAIRMAN

ATTEST:
CHANDING PLOCKLEY, COUNCE CLERK
KATRINA L. BUCKLEY, COUNCE CLERK



## ADMINISTRATIVE COMMENT

# ST. TAMMANY PARISH MCBART, R. COOPER MAKISH PRISUBST

The following recommendations for the below listed Performance & Warranty Obligations are as follows:

1. Aahron Parc Subdivision, 2nd Filing
2. Aahron Parc Subdivision, 2nd Filing
Extended Warranty Obligation - \$73,800.00 - Release
2. Bedior Creek Subdivision, Parted C-1
3. Grand Cales Subdivision, Parted C-1
Extended Warranty Obligation - \$54,800.00 - Extend
4. Gates Islandischiston, Parced D-2
Extended Warranty Obligation - \$54,800.00 - Extend
4. Gates Islandischiston, Parced D-2
Extended Warranty Obligation - \$54,800.00 - Extend
6. Sherry Court (Angelie Extraes Subdivision)
Warranty Obligation - \$54,800.00 - Extend
6. Sherry Court (Angelie Extraes Subdivision)
Warranty Obligation - \$54,800.00 - Extend
7. Watercross Parkway (Timber Vehiculae Bridge)
Warranty Obligation - \$55,000.00 - Release
8. Watercross Parkway (Readway)
Warranty Obligation - \$54,800.00 - Release

INCHES OF SOCIAL SIGNA	100000	
Ashton Parc Subdivision, 2nd Filing	WARRANTY	Release
Amount: \$73,800.00	(Extended)	
Expires: October 27, 2020		
Ward 8, District 8		
Bedico Creek Subdivision, Parcel C-1	WARRANTY	Release upon expiration
Amount: \$18,800.00		
Expires: October 18, 2020		
Ward 1, District 1		
Grand Oaks Subdivision, Phase 2-C	WARRANTY	Extend for one (1) year or
Amount: \$54,600.00	(Extended)	until the work is satisfactorily
Expires: October 18, 2020		accomplished.
Ward 1, District 1		
Guste Island Estates Subdivision, Parcel D-2	WARRANTY	Extend for one (1) year or
Amount: \$64,300.00	(Extended)	until the work is satisfactorily
Expires: October 9, 2020		accomplished.
Ward 1, District 4		
Sherry Court (Angelic Estates Subdivision)	WARRANTY	Extend for one (1) year or
Amount: \$4,400.00		until the work is satisfactorily
Expires: October 16, 2020		accomplished.
Ward 3, District 2		
The Preserve at River Chase Subdivision, Phase 1-B	WARRANTY	Extend for one (1) year or
Amount: \$14,300.00		until the work is satisfactorily
Expires: October 19, 2020		accomplished.
Ward 1, District 1		
Watercross Parkway (Timber Vehicular Bridge)	WARRANTY	Release
Minor Subdivision #MS13-01-003		
Amount: \$25,000.00		
Expires: January 8, 2021		
Ward 1, District 1		
Watercross Parkway (Roadway)	WARRANTY	Release
Minor Subdivision #MS13-01-003		
Amount: \$48,600.00		
Expires: January 8, 2021		



August 21, 2020

St. Tammany Parish Council P.O. Box 628 Covington, LA 70434

Re: Watercross Parkway (Timber Vehicular Bridge) - Minor Subdivision #MS13-01-003 Warranty Obligation - \$25,000.00 - LOC #540

The Warranty Obligation in the amount of \$25,000.00 expires January 8, 2021 and is scheduled for review by the Parish Council at the September 3, 2020 meeting. Honorable Council Members,

This office has inspected the site. All work covered by this Warranty Obligation is satisfactory.

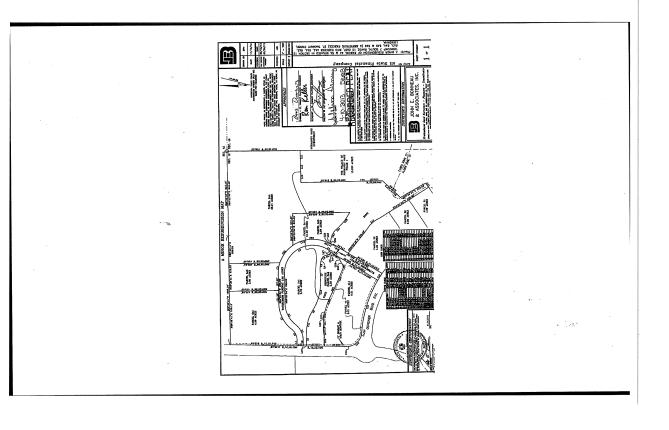
Therefore, it is recommended that the Warranty Obligation be released. This is a public access subdivision and the Parish is responsible for all maintenance.

Sincerely, Jay B. Watson, P.E. Parish Engineer

Attachments: Recorded Resubdivision Map No. 5160B

Mr. Ross Liner, ALO, PTP, CFM
Mr. Ross Liner, ALO, PTP, CFM
Ms. Tile bander
Ms. Tile band anner
Ms. Tile band with Recorded Resubdivision Map
Mr. Cary Menard with Recorded Resubdivision Map
Mr. Shannon Davis with Recorded Resubdivision Map
Ms. Shannon Davis with Recorded Resubdivision Map
Ms. Shannon Davis with Recorded Resubdivision Map
Ms. Land Anger
Mr. Land Carbiner, P.E.
Mr. Headore Reynolds, P.E.
Ms. Hely Thomas, P.E.
Ms. Hely Thomas, P.E.
Ms. Land Shan, Miller Will Recorded Resubdivision Map
Ms. Sa Phanner with Recorded Resubdivision Map
Ms. Sa Phanner with Recorded Resubdivision Map
Mr. Losh Wainer, All State Financial Company
Mr. James E. Powell, P.E., Kiyle Associates, LLC
Mr. James E. Powell, P.E., Kiyle Associates, LLC

JAY B, WATSON, P.E, PARISH ENGINEER | DEPARTMENT OF FUBLIC WORKS P.O. BOX 628 | COVINGTON, LOUISIANA | 17064 | 17047SON@STFGOV.ORG | 985-8896-2552 WWW.STFGOV.ORG





August 21, 2020

St. Tammany Parish Council P.O. Box 628 Covington, LA 70434

Re: Watercross Parkway (Roadway) - Minor Subdivision #MS13-01-003 Warranty Obligation - \$48,600.00 - LOC #536 Honorable Council Members, The Warranty Obligation in the amount of \$48,600.00 expires January 8, 2021 and is scheduled for review by the Parish Council at the September 3, 2020 meeting.

Therefore, it is recommended that the Warranty Obligation be released. This is a public access subdivision and the Parish is responsible for all maintenance.

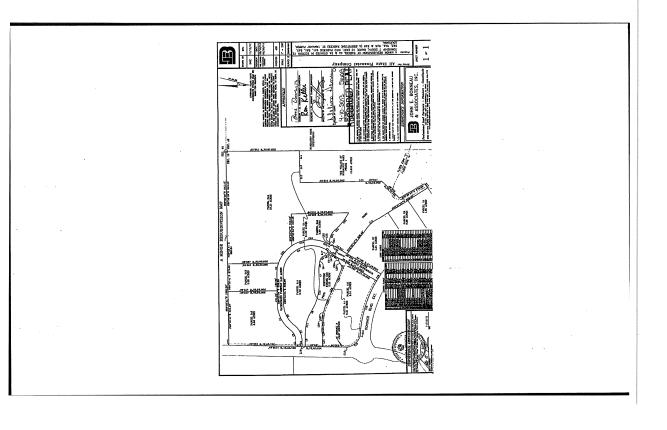
This office has inspected the site. All work covered by this Warranty Obligation is satisfactory.

Sincerely, Jay B. Watson, P.E. Parisal Engineer

Attachments: Recorded Resubdivision Map No. 51608

xx: Honorable Marry Dean
Mr. Ross Lie, A(Dr.), PTP, CFM
Ms. Helen Lambert
Ms. Lesile Long
Ms. The Broad Mary Ms. The Broad Ms. Edward Resubdivision Msp. Ms. The Broad Resubdivision Msp. Ms. The Broad Ms. Edward Ms. Edw

JAY B, WATSON, P.E. PARINI ENGINEER | DEPARTIVENT OF PUBLIC WORKS P.O. BOX 628 | COVINGTON, LOUISIANA | JAWATSON@STITCOV.ORG | 985-598-252 www.stigov.org



ROAD INVENTORY#

ST. TAMMANY ROAD INVENTORY
SUMMARY DATA

COMMUNITY Covington
(to be filled out by office personnel)

WARD DISTRICT\_

CLOSEST STATE HWY\_

BARN (515

		SECTION	T	ROADWA	Y DATA	DITION	REMARKS:
		TOWNSHIP	STATION	I ENGTH	SURFACE	MIDTH	REMARKS: INTERSECTION/ SURFACE TYPE/ STREET DIRECTION  KUNS NE 95 OCHONOR BUS
ROAD NAME	GENERAL LOCATION	RANGE 47-7-[]	O	919	C		ruis 1/2 40
Watercross Farkway							
Har Notely			-			٠.	
							turns west
			919	1120			
* *							
		-					endo at intersection with Ochoner Blid.
			2039				with Ochoner Bura.
in the second se					-		
4.				·			
			/		•		
				•			;
1							
ROW:							0
MAP NO.:							
ORDINANCE NO.:							
ORDINANCE DATE:							1 4

ROAD INVENTORY #	
B018042	

ST. TAMMANY ROAD INVENTORY SUMMARY DATA

DISTRICT (

COMMUNITY Covington (to be filled out by office personnel)

CLOSEST STATE HWY 21

BARN 1515

		SECTION		ROADWA	Y DATA		
		TOWNSHIP			CON	DITION	REMARKS:
ROAD NAME	GENERAL LOCATION	RANGE		LENGTH	SURFACE	WIDTH	INTERSECTION/ SURFACE TYPE/ STREET DIRECTION
Water Cross Parkway Bridge		47-7-11	0	45	Timber		
Parkuray Bridge							
je je							
							Y
					-		
:							
	-						
	-						
	-						
NAC IN.							
	"						
	`						
,							
ROW:							
MAP NO.:							к
ORDINANCE NO.:							*
ORDINANCE DATE:							
OLIDITATIVE DATE:							
			1.				——————————————————————————————————————