## ST. TAMMANY PARISH COUNCIL

### ORDINANCE

ORDINANCE CALENDAR NO: <u>6005</u>	ORDINANCE COUNCIL SERIES NO:
COUNCIL SPONSOR: <u>BLANCHARD/BRISTER</u>	PROVIDED BY: <u>PUBLIC WORKS</u>
INTRODUCED BY:	SECONDED BY:
ON THE $\underline{12}$ DAY OF $\underline{JULY}$ , $\underline{2018}$	
AN ORDINANCE TO CORRECT INVENTORY TO INCLUDE MEINTERAL; AND 2 HENRY HUN 6 & 7, DISTRICTS 2, 6 & 7	RINO ROAD; EVERARD DRIVE
updating/amending periodically to provide for corre	Selective Road and Drainage Inventories require ections/additions/deletions to the road and drainage epartment of Engineering, Director of Public Works, ge Maintenance by Area Foreman; Act of Exchange
THE PARISH OF ST. TAMMANY HEREBY Road and Drainage Maintenance System Inventory	ORDAINS, that the St. Tammany Parish Selective is amended as follows:
	t, located north east off Berry Todd Road in Ward 7,
district 6; and	y 375 feet, located east of Everard Drive in Ward 6,
Road in Ward 2, District 2; and	nately 250 feet, located southwest off Henry Hunt tely 270 feet, located northwest off new Henry Hunt
BE IT FURTHER ORDAINED, that the Depart and/or remove the appropriate streets signs as necess	tment of Public Works is directed to obtain, place, sary to effectuate said amendments.
REPEAL: All ordinances or parts of Ordinances	in conflict herewith are hereby repealed.
SEVERABILITY: If any provision of this Ordin not affect other provisions herein which can be given the provisions of this Ordinance are hereby declared	
EFFECTIVE DATE: This Ordinance shall become	me effective fifteen (15) days after adoption.
MOVED FOR ADOPTION BY:	SECONDED BY:
WHEREUPON THIS ORDINANCE WAS SUE FOLLOWING:	BMITTED TO A VOTE AND RESULTED IN THE
YEAS:	
NAYS:	
ABSTAIN:	

ABSENT:
THIS ORDINANCE WAS DECLARED DULY ADOPTED AT A REGULAR MEETING OF THE PARISH COUNCIL ON THE $\frac{2}{2}$ DAY OF $\frac{\text{AUGUST}}{\text{AUGUST}}$ , $\frac{2018}{\text{SERIES}}$ ; AND BECOMES ORDINANCE COUNCIL SERIES NO
S. MICHELE BLANCHARD, COUNCIL CHAIRMAN
ATTEST:
THERESA L. FORD, COUNCIL CLERK
PATRICIA P. BRISTER, PARISH PRESIDENT
Published Introduction: JUNE 27, 2018 , 2018
Published Adoption:, <u>2018</u>
Delivered to Parish President:, 2018 at
Returned to Council Clerk: , 2018 at

#### **ADMINISTRATIVE COMMENT**

Administrative Department: Public Works	

PURPOSE: To provide for corrections/additions/deletions to the road and drainage inventory based upon recommendation of the Department of Engineering, or Certificates of Road and/or Drainage Maintenance by Area Foremen, specifically:

1. Merino Rd. (NEW ID), 18' gravel road runs NE off Berry Todd Rd. for 350 ft. Ward 7, District 7- has been maintained by the parish

Reference No.

- 2. Everard Dr. lateral (NEW ID), runs east of Everard Dr. (R06H056) for 375 ft.- 4 ft. wide Ward 6, District 6- as per Hickory Dell subdivision plat
- 3. Henry Hunt Rd. lateral (NEW ID) runs SW off Henry Hunt Rd. (R02O034) for 250 ft., 2 ft. wide Ward 2, District 2- as per Councilman Fitzgerald has been maintained by the parish
- 4. Henry Hunt Rd. lateral (NEW ID) runs NW off new Henry Hunt Rd. lateral for 270 ft., 3 ft. wide Ward 2, District 2- as per Councilman Fitzgerald- has been maintained by the parish

RECOMMENDATION: The Public Works Department recommends adoption.



Parish Representative

### St. Tammany Parish Government Department of Public Works

P. O. Box 628

Covington, LA 70434 Phone: (985) 898-2557 Fax: (985) 875-2450

dpw@stpgov.org

# **CERTIFICATE OF ROAD MAINTENANCE**

Date: 5 31 18	
This is to certify that Merino Rd.  located CURS NE DE Bur  has been maintained by Parish forces on a pe	7
Ward: District:	Width: 18  Road Bed: Gravel  Length: 350 ft.
Homo N. anere	

05/31/2018 07:54

985-875-2450

PUBLIC WORKS

PAGE 01/02



# St. Tammany Parish Government

Department of Public Works
P. O. Box 628
Covington, LA 70434
Phone: (985) 898-2557
Fax: (985) 875-2450
dpw@stpgov.org

## CERTIFICATE OF ROAD MAINTENANCE

Date: 5 31 (8	
This is to certify that Mouno Rd.	
located runo NE A Ber	ry Jodd Ra.
has been maintained by Parish forces on a	ر periodic basis for a period of three (3) years.
Ward:	Width: 18
District:	Road Bed: Atowal
	Length: 350 ft.
18 Minuse	
Parish Representative	

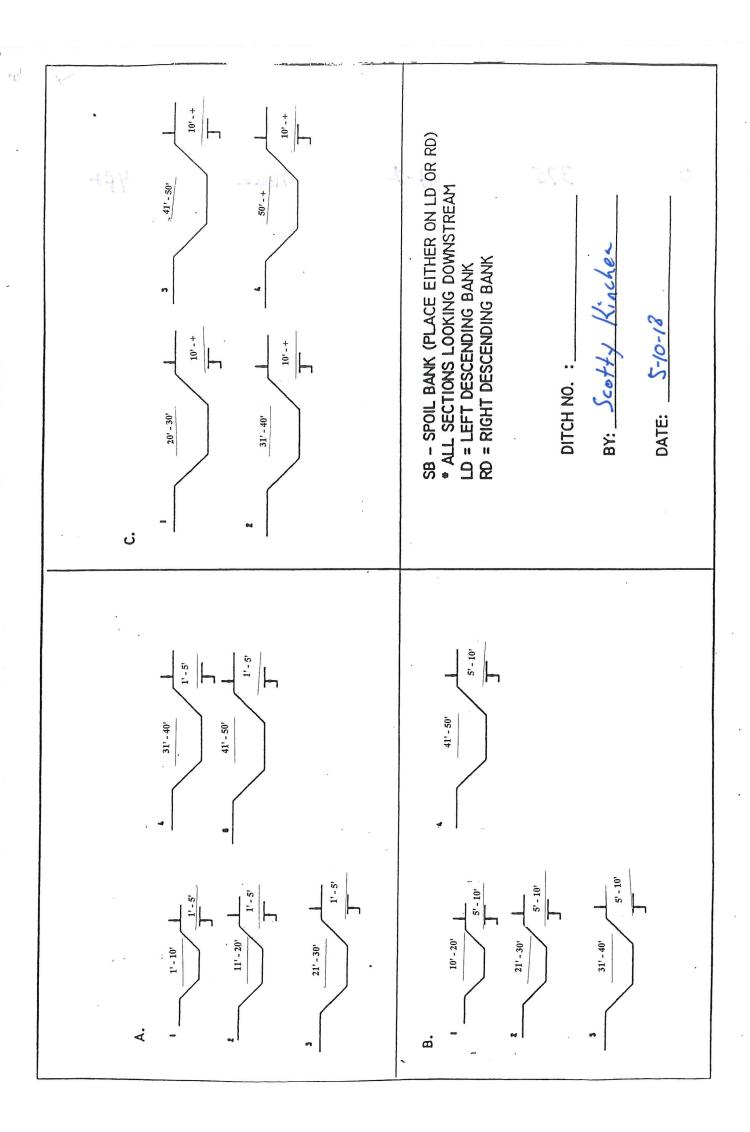


# ST. TAMMANY PARISH DEPARTMENT OF PUBLIC WORKS P. O. Box 628 COVINGTON, LA 70434 PHONE: (985) 898-2557 FAX: (985) 875-2450 E-MAIL: DPW@STPGOV.ORG

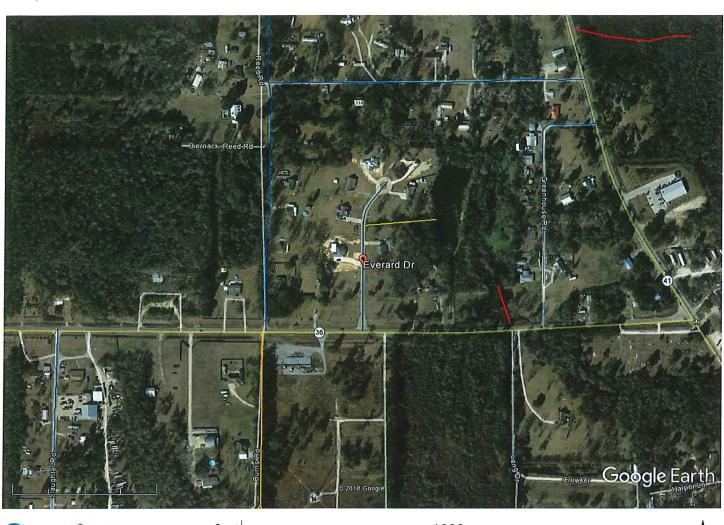
Pat Brister Parish President

# **CERTIFICATE OF DRAINAGE MAINTENANCE**

Date: 51	0-18			
This is to	certify that the ditch lo	cated		
East	of Everard	Pc		
1.	Has been maintair of three (3) years p		es on a periodic bas	is for a period
2.	Is a natural drain.			
This ditch s	should be referenced attached.	by Road ID# <u>R</u>	06 H056	_ and description
			4	
Ward:	x :		Width:	
District:	) a		length: 375	•
Scott Parish Repr	Kinchen	<del></del>		



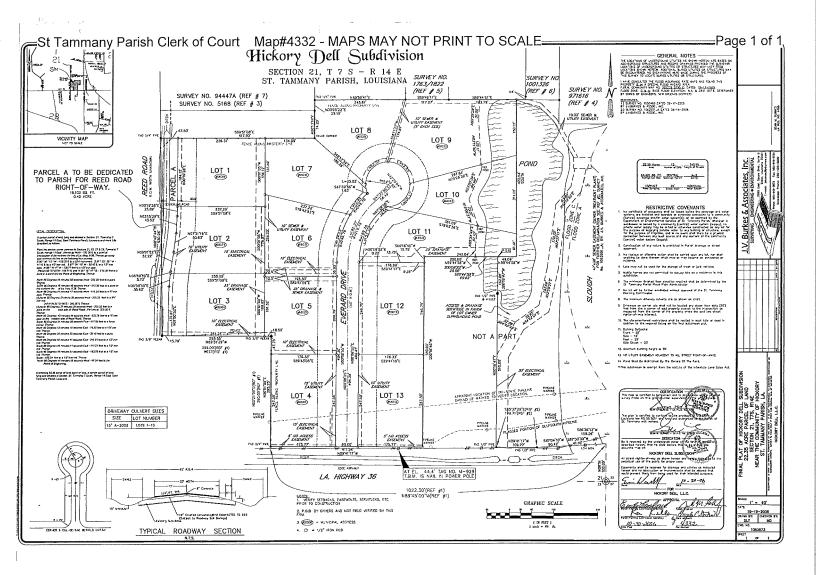
STATIONS	TYPE	SPOIL BANK	APPROXIMATE DEPTH
	A-2	none	<u>468</u>
то			
то			
то —			·
			<u></u> 2.
то			
то ——			
To			



Google Earth

feet 1000 meters 500

A





Parish Representative

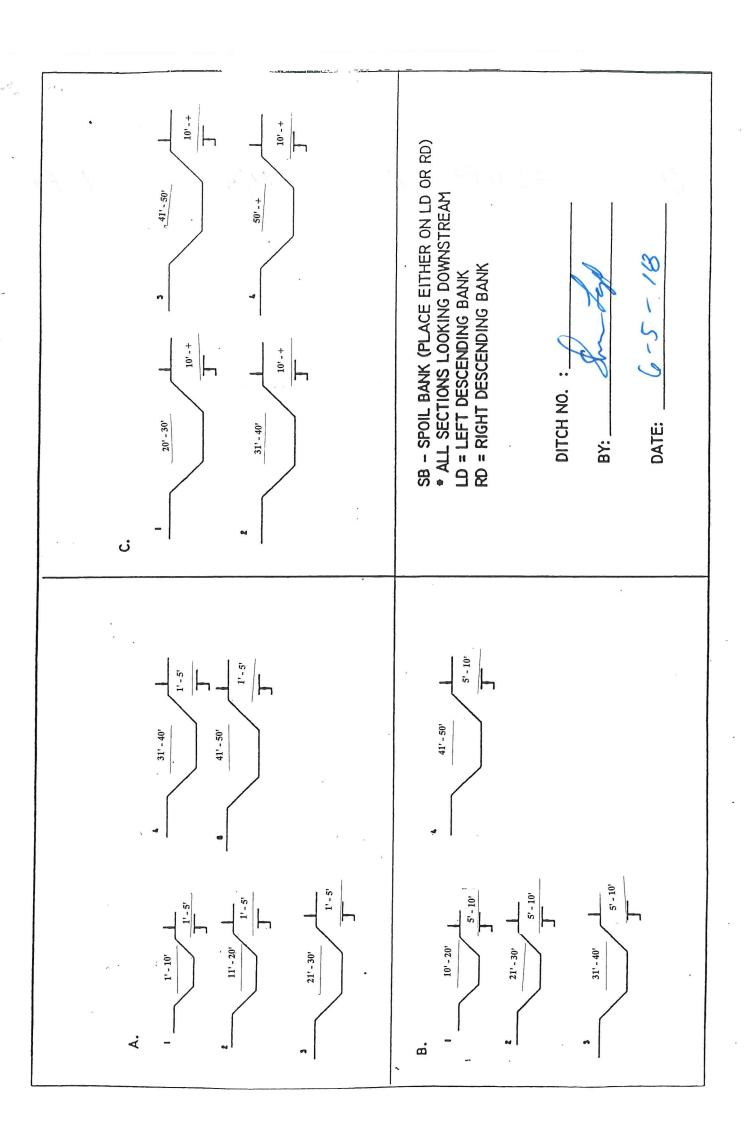
# ST. TAMMANY PARISH

DI. I AMINIAN I I AMBIN DEPARTMENT OF PUBLIC WORKS P. O. Box 628 COVINGTON, LA 70434 PHONE: (985) 898-2557 FAX: (985) 875-2450 E-MAIL: <u>DPW@STPGOV.ORG</u>

Pat Brister Parish President

# CERTIFICATE OF DRAINAGE MAINTENANCE

Date: 6-5-18
This is to certify that the ditch located  Henry Hunt Rd:-runs Swappen Henry Hunt Rd  1. Has been maintained by Parish forces on a periodic basis for a period of three (3) years prior to 1998.
2. Is a natural drain.
This ditch should be referenced by Road ID # <u>ROZOO 34</u> and description of same is attached.
Ward: 2
District: 2 length: 250 Lt.
Let



STATIONS	TYPE	SPOIL BANK	APPROXIMATE DEPTH
	4_A	NA	
то			
то —			
to			÷,
то			
			<i>*</i>

.



Google Earth

feet meters 100



Parish Representative

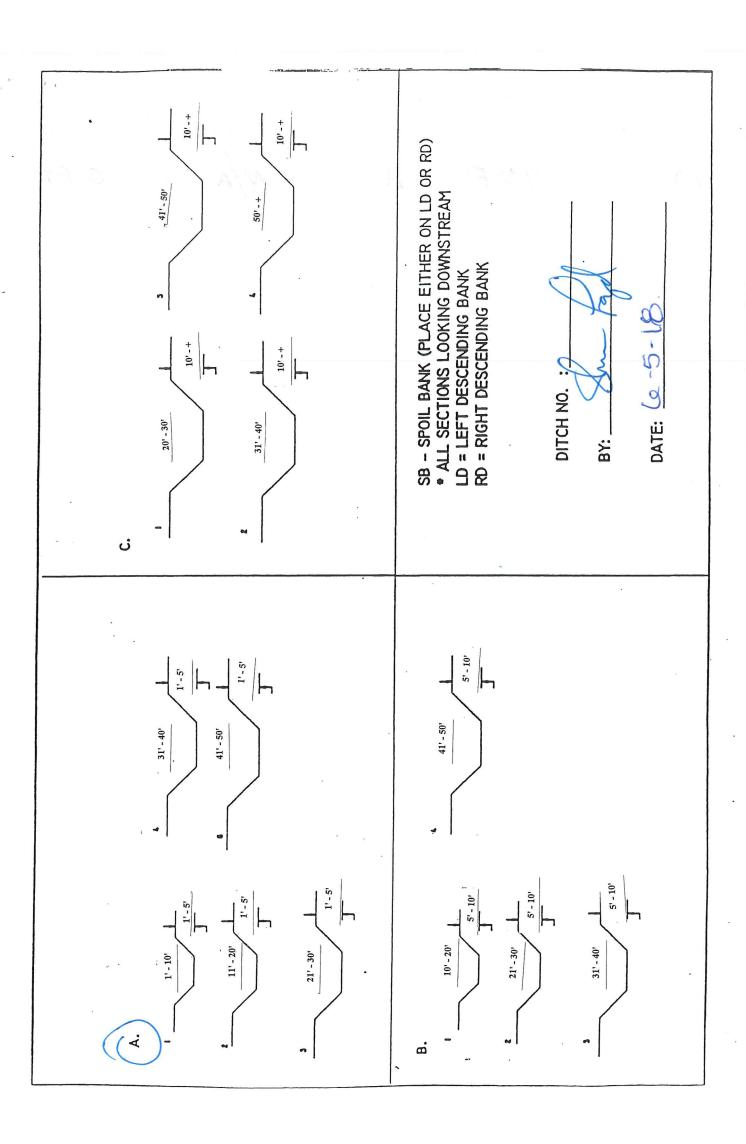
# ST. TAMMANY PARISH

DEPARTMENT OF PUBLIC WORKS
P. O. BOX 628
COVINGTON, LA 70434

COVINGTON, LA 70434
PHONE: (985) 898-2557
FAX: (985) 875-2450
E-MAIL: DPW@STPGOV.ORG

Pat Brister Parish President

### CERTIFICATE OF DRAINAGE MAINTENANCE



•	STATIONS	TYPE	SPOIL BANK	APPROXIMATE DEPTH
0	- то <u>270 F</u> t	A	NA	2 F+
	- то			
	- то			
	то		<del></del>	
<u> </u>	то ———			
•	то —	,		<del></del>
	- TO			
	то ———			***************************************
				g <sup>f*</sup>
				<sup>ر</sup> ه

•



Google Earth

feet 500 meters 100

